# Internet Resources for Royalty Owners

# Oklahoma NARO Convention May 8<sup>th</sup>, 2013

# GOAL:

Show and demonstrate Internet Resources: (Websites, Web-Apps, Phone/Tablet Apps and Newsletters) to assist Royalty Owners research, post questions and stay informed.



By: Jack Fleet, CMM jack@fleetco.com 214-354-5224 Fleet Energy Company, LLC

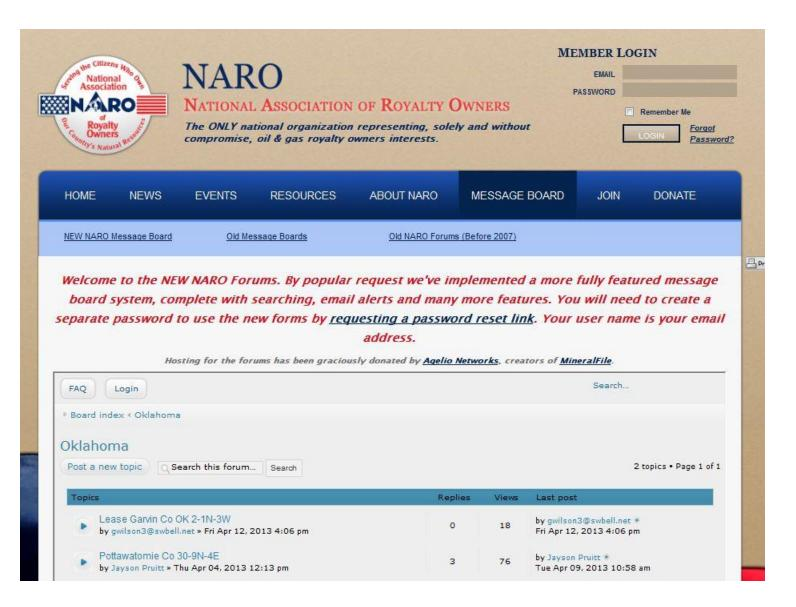
Fleet Family Mineral Properties, Inc. Fleet Dickey Mineral Properties, LLC



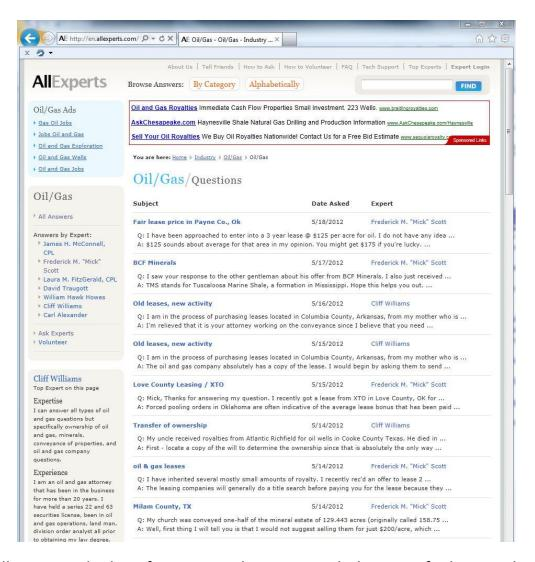
Website URL	Description
Blogs	
www.naro-us.org/forum	NARO General Message Board. Boards are divided by state and county or subject matter. Contain information regarding leasing activities, division orders, geophysical permit and many other topics important to mineral and royalty owners.
www.allexperts.com/el/Oil-Gas/	Allexperts is an excellent source for specific questions to be posted and answered. For leasing, title, partition and pooling. Make sure you have details of your question prepared for these experts to answer your questions.
www.Linkedin.com/	There many groups and companies on this Business networking site. It like Facebook of the business world. Groups to look for include. NARO, OIPA, IPAA, Mineral Rights & Royalty Owners.
County Records	
www.okcountyrecords.com/	Oklahoma Public Land Records for all but 15 counties, some of which have their own online search; such as Oklahoma County. Records for county clerk and civil, title and lien search, plat maps and deed records. FREE to Search and return Indexes on your search criteria. Download or print copies are about \$1.00 per page. Setting up an account does not require you to make a purchase. Preview/Print Tokens are \$1.00 each.
www.courthousedirect.com/	Links to courthouses records, Grantor/Grantee Indexes and document images of Real Property Records across the United States. County coverage is somewhat limited in Oklahoma and other states compared to other companies but a good place to start if you need to look up indexes or records. Free to search, requires login to download documents.
www.naco.org/	National Associate of Counties. A great resource if you need to find contact information for any county in the United States. Including email address of each office. Click About Counties > Find A County to get started.
Geology/Land	
www.geology.com	A great source of education on geology, from what are minerals, rouge fractures, LNG, Mineral Rights, shale plays and so much more.
www.ogs.ou.edu/level2-geology.php/	Oklahoma Geological Survey. Geology Rocks! Learn about shale plays in the state and many other energy related topics.
http://www.google.com/intl/en/earth/index.html www.earthpoint.us	Google Earth. Locate your mineral properties. Combined with Earthpoint.us you can search by Township and Range. Earthpoint allows searches on Google Earth using the United States Public Land Survey.

Website URL	Description
Unclaimed Property	
www.unclaimed.org/	Website "Representing State Governments that actively find owners while protecting forgotten funds until claimed". Opens windows to each state to search for unclaimed funds.
http://OK.gov/unclaimed/index.php	Straight to the Oklahoma unclaimed property website. Have you check for unclaimed property recently?
www.occeweb.com/MOEASearch/index.aspx	MOEA – Mineral Owners Escrow Account. Check here for funds that have been put in suspense for an extended period of time.
Legislative	
www.OIPA.com	Oklahoma Independent Petroleum Association membership is mostly small and large oil and natural gas producers but also included service, supply drilling companies as well as Mineral Owners.  Committed to promoting the interest and welfare of independent oil and gas operators, working interest owners, royalty owners and those businesses who provide services for the energy industry. Focused on legislative, regulation and industry affairs.
www.ipaa.org	The independent Petroleum Association of America. A membership based national trade association representing independent oil and natural gas producers. IPAA also works closely with independent national, state and regional associations such as NARO to ensure a strong, viable domestic oil and natural gas industry.
Subscription Only	
www.drillinginfo.com	This site is expensive but very comprehensive on drilling, permitting, production and leasing information in multiple states. You can also setup Virtual Scouts that email activity to you on a daily or as activity occurs basis.
www.oil-law.com	The least expensive paid subscription service, Well-Data for Oklahoma. Provided well information in an easy to review map based on Township and Range.
www.pangaeadata.com	Review well records, regulatory orders and applications with the OCC. Setup searches on areas or operators and have emailed on a daily basis.
APPS	
Baker-Hughes Rig count	Easily see where drilling activity is high, clicking on a rig will give additional detail.
SLB Glossary	Industry related terms and definitions, enter a search and related terms come up.
Arrow Engine Company Oil & Gas Prices	Prices are provided by a third party but it is a nice little app to check, Crude Oil, Natural Gas, Dow Jones and NASDAQ activity.
PennEnergy	Oil and Gas Industry news. US and Globally news.

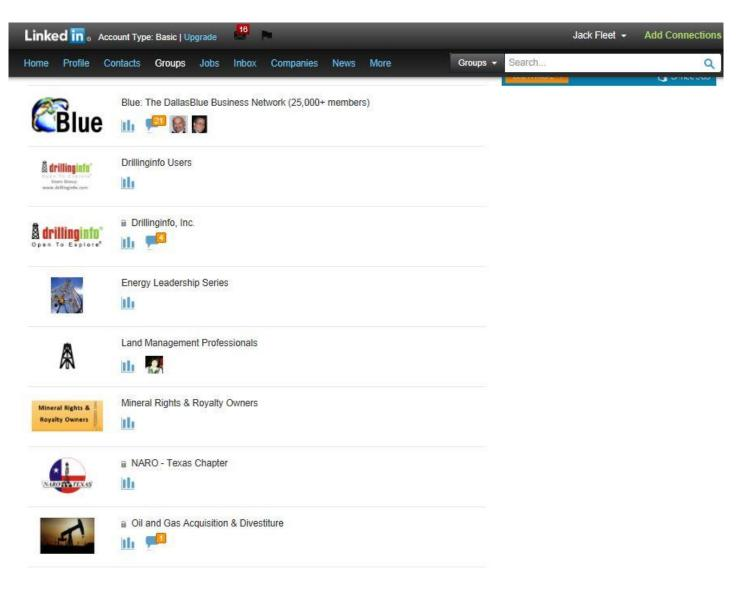
Website URL	Description
Well/Lease information	
http://www.occeweb.com/	Oklahoma Corporation Commission Home Page.
http://www.occeweb.com/Orawebapps/OCCO	Oil and Gas Division Databases and Web Applications including New Well Browse and Oil and Gas Data
raWebAppsone.html	Mining (a GIS View with a very flexible search tool is available).
http://www.occpermit.com/WellBrowse/	New Well Browse Home page.
http://imaging.occeweb.com/	OCC Imaged Documents Web Application Page.
http://newsok.com/more/drilling%20reports	The Oklahoman's online news week day reports of Oil and Gas prices, completions and intents filed.
Other	
http://g2partnersllc.com/	Bottom of page and join the mailing list for Notable News in the Oil and Gas Industry from G2 Partners, LLC a services company.
www.sos.ok.gov/corp/corpInquiryFind.aspx	Oklahoma Secretary of State: Corporate Entities Search. Have an Oklahoma company contacting you and want to know a little more about them. Search for their business on the Secretary of State's website.
www.nadoa.org	National Association of Division Order Analysts. Developed a Model Form Division Order that is acceptable in the state of Oklahoma in substitute for the Division Order sent by Payors/Operators.
www.OERB.com	
www.ok.gov/marginalwells/	Marginal Well Commission researching, locating marginal wells in the state of Oklahoma. Researching how to extend the life of marginal wells and to communicate with National and Regional entities on how to improve marginal wells.



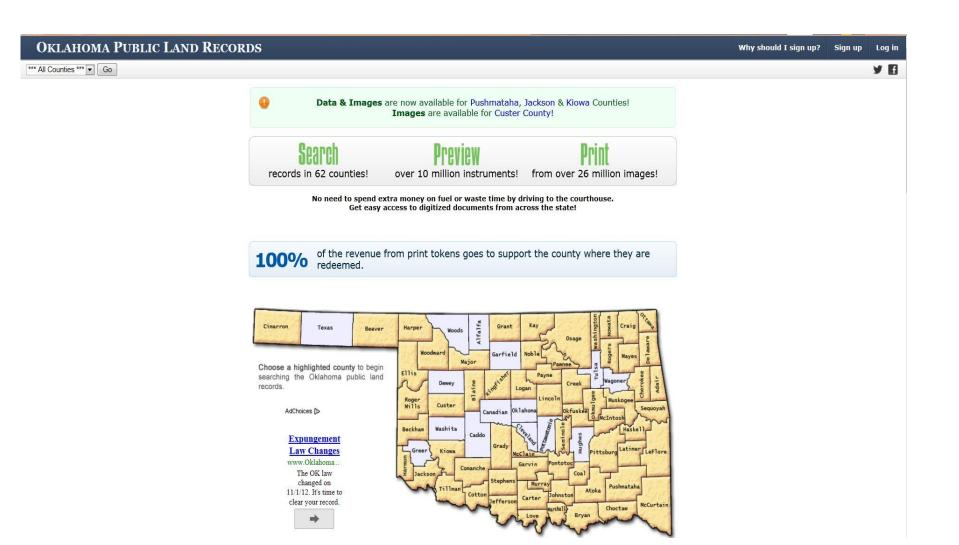
NARO is an excellent source of information. Check both the NEW and Old Message boards.



AllExperts, the list of experts in this group include a Certified Mineral Manager and Certified Professional Landmen. The responses are very good but adequate detail in your inquiry is required for a complete response.



Linkedin.com a business network of individuals, companies and groups. Free to create an account. There are many Oil and Gas related groups and businesses you can subscribe to receive news feeds.



OKCountyRecords.com is connected to a large number of Oklahoma Counties with access to Deeds, liens, Oil and Gas leases, Plat Maps and more. FREE to search. Click on a County and get started.

CH FOR LAND RECORDS						
	NACES COMES CONTRACTOR					
a Range: March 1991 - May						County Clerk Lori Fulks
ige Range: July 1991 - May	3, 2013					
to Search For: (last first)						
o Search For:	i					
nent Number to Search For:	All Prefixes					
nent Type to Search For:	All Instrument Types					
age to Search For:						
ted:	Section:	Township	: Range:	-	Lot:	
	ALL 🕶	ALL 🔻	ALL 🔻		ALL 🔻	
l:	Add/Subdiv	No Add/	Subdiv			
	Block			Lo	t:	
ling Date Range:	[ t	0				
n Instruments						

You can search by Legal to find other leases in your area of interest. Or search by Name.

earch

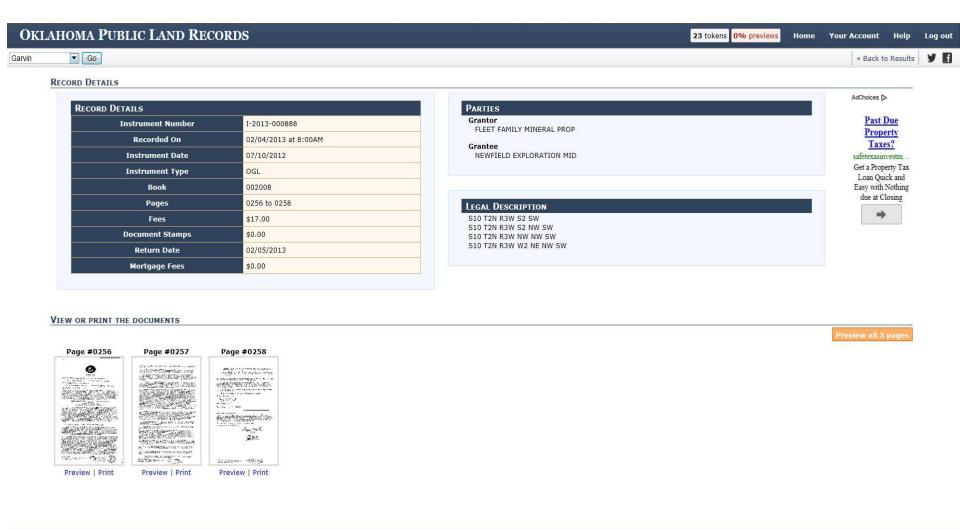
## Flat Fee Wills & Probate

www.houstontxprobate.com

James M Bright, Atty at Law Serving Harris and Montgomery Counties,

Туре	Recorded On ↓	Parties	Book	Page	Legal Description
ASSIGNMENT	05/03/2013	Grantor - JP DRILLING FUND LLC Grantee - BUFFALO CREEK LLC	002016	0622 - 0623	S10 T2N R3W NE NE NE
ORDER	04/18/2013	Grantor - EST:CADENHEAD, RALPH Grantee - GENRE, DIANE	002014	0822 - 0825	S10 T2N R3W SE S10 T2N R3W S2 NE S10 T2N R3W W2 NE NE S10 T2N R3W E2 NW NE S10 T2N R3W R2 NE
AGREEMENT	03/01/2013	Grantor - NEWFIELD EXPLORATION MID-CONTINENT INC Grantee - DCP MIDSTREAM LP	002010	0383 - 0386	S01 T3N R4W Partial S02 T3N R4W Partial S03 T3N R4W Partial S05 T3N R4W Partial S06 T3N R4W Partial S07 T3N R4W Partial More Legal Descriptions
ROW	02/20/2013	Grantor - FLOYD LAND AND CATTLE COMPANY Grantee - DCP MIDSTREAM	002009	0582 - 0586	S15 T2N R3W NW NE NW Parti S10 T2N R3W E2 E2 W2 Partial S10 T2N R3W W2 SE SW Partia
ROW	02/20/2013	Grantor - IVEY, RAYMOND Grantor - IVEY, NORMA Grantee - DCP MIDSTREAM	002009	0579 - 0581	510 T2N R3W W2 NW NE
ASSIGNMENT	02/07/2013	Grantor - ENERGY LEASE ACCOUNT Grantee - NEWFIELD EXPLOR MID-CONT	002008	0549 - 0550	\$10 T2N R3W SW NE \$10 T2N R3W E2 NW NE \$10 T2N R3W NW NE NE \$10 T2N R3W NE SE NE \$10 T2N R3W W2 SE \$10 T2N R3W NE SE <b>More Legal Descriptions</b>
OGL	02/06/2013	Grantor - FLEET DICKEY MINERAL PROPERTIES Grantee - NEWFIELD EXPLOR MID-CONT	002008	0400 - 0402	S10 T2N R3W S2 SW S10 T2N R3W S2 NW SW S10 T2N R3W NW NW SW S10 T2N R3W W2 NE NW SW
OGL	02/04/2013	Grantor - FREEMAN TRTEE, DANIEL Grantor - KALMAR, MARGARET Grantee - NEWFIELD EXPLORATION MID	002008	0259 - 0261	S10 T2N R3W S2 SW S10 T2N R3W S2 NW SW S10 T2N R3W NW NW SW S10 T2N R3W W2 NE NW SW
OGL	02/04/2013	Grantor - FLEET FAMILY MINERAL PROP Grantee - NEWFIELD EXPLORATION MID	002008	0256 - 0258	\$10 T2N R3W \$2 SW \$10 T2N R3W \$2 NW SW \$10 T2N R3W NW NW SW \$10 T2N R3W W2 NE NW SW
OGL	02/04/2013	Grantor - P.A.W.N. ENTERPRISES L.C. Grantee - NEWFIELD EXPLORATION MID	002008	0251 - 0253	S10 T2N R3W S2 SW S10 T2N R3W S2 NW SW S10 T2N R3W NW NW SW S10 T2N R3W W2 NE NW SW

# Search Results

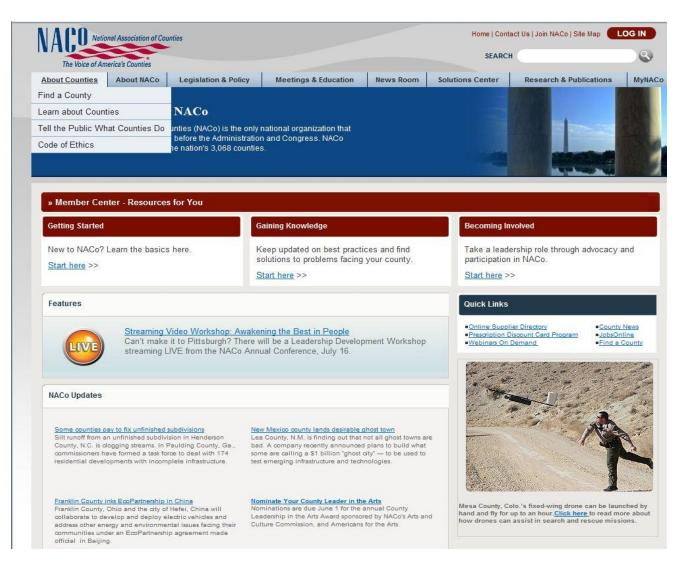


Preview of one search.

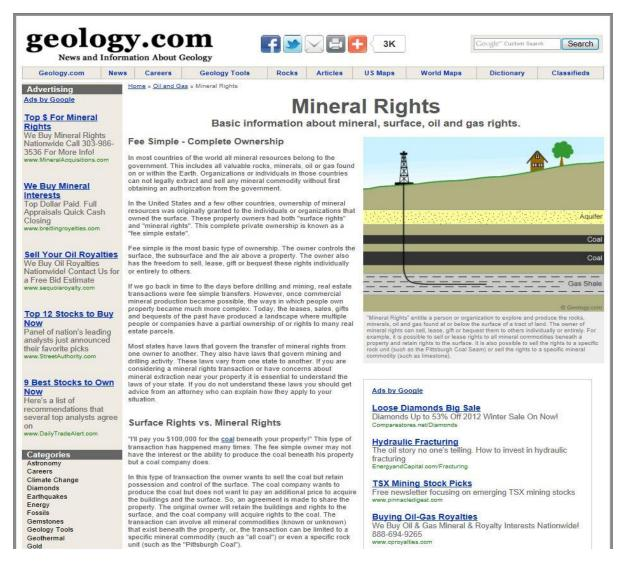
Contact KellPro Inc. Terms of Service API Help

From here: Once you have tokens or credit either preview or print, you can save this on your computer as a PDF file.

Service Provided By: KELPRO



Need to find a county in the United States? This site has a listing of every county and contact information. Just click About Counties > Find a County.



Excellent Source of what makes our industry tick. Articles from "What are Minerals?" and "Decline Curve – Falling Royatly Payments" to Meteorites. Everything you want to know about geology.







**HOME** 

▶ PUBLICATIONS
DOWNLOADS, SALES

**STAFF** 

- ▶ CALENDAR
- ABOUT OGS
- CONTACT US
- LINKS
- ▶ MEWBOURNE COLLEGE OF EARTH AND ENERGY
- UNIVERSITY OF OKLAHOMA

ENERGY

OPIC PETROLEUM INFO

GEOLOGY

**EARTHQUAKES** 

EDUCATION, OUTREACH

MAPPING

MEETINGS

## **GEOLOGICAL STUDIES**

Throughout the years, the Survey has studied many types of geologic hazards in Oklahoma, including <u>earthquakes</u>, abandoned mines, and sometimes localized events where gas or oil found a surface outlet in a pond or stream. The OGS has examined hazardous waste, water issues, industrial minerals, and many other topics important to Oklahoma. Below are some highlights of that work.

My Favorite Outcrop: Robbers Cave State Park: The Bartlesville Sandstone, by Richard D. Andrews, reprinted from the OCGS Shale Shaker

<u>2012 Update of Southern Mid-Continent Theses and Dissertations</u>, by Neil H. Suneson, reprinted from the OCGS Shale Shaker

The Cretaceous of Southern Oklahoma—The Society's Spring 2012 Field Trip, by Neil H. Suneson, reprinted from the OCGS Shale Shaker

My Favorite Outcrop: Custer County Oysters by Neil H. Suneson, reprinted from the OCGS Shale Shaker

My Favorite Outcrop: Caney Shale by Richard D. Andrews, reprinted from the OCGS Shale Shaker

My Favorite Outcrop: Black Mesa Basalt by Neil H. Suneson, reprinted from the OCGS Shale Shaker

Arkoma Basin: Past, Present and Future by Neil H. Suneson, reprinted from the OCGS Shale Shaker

Petrified Wood in Oklahoma, a PowerPoint presentation from OGS Geologist Neil H. Suneson

Dooch Conditions Arkama Dasin: Outstand to Wall Lags a Dougr Daint

#### GEOLOGY

## THE BOOCH SANDSTONE, ARKOMA

## BASIN: OUTCROPS TO WELL LOGS

PPT PRESENTATION, SLIDES FROM OGS GEOLOGIST NEIL H. SUNESON

## **GEOLOGIC HAZARDS**

PICHER FIELD, TAR CREEK

## INDUSTRIAL MINERALS

LINKS

#### WASTE DISPOSAL

SURFACE AND SUBSURFACE

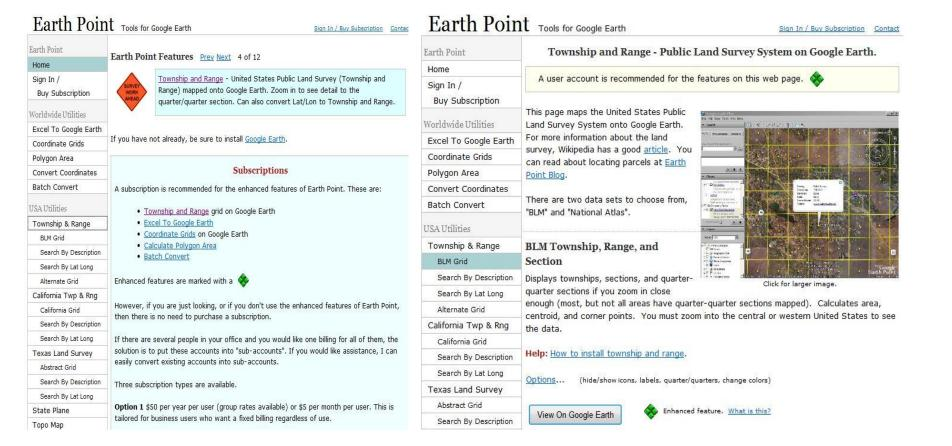
### **NEW! PETRIFIED WOOD IN OKLAHOMA**

POWERPOINT PRESENTATION BY OGS GEOLOGIST NEIL H. SUNESON

## **WATER STUDIES**

HYDROLOGY LAB, DR. KYLE MURRAY

HYDROLOGIC ATLAS SERIES



Earthpoint.us is a service that overlays data such as Township and Range PLS data on Google Earth. What to find your mineral tract this is a good service to use. From Free to an annual fee, depending on your profession and anticipated used.



Go to Earthpoint.us
Sign in, Click on the Township & Range where you can search by description
Free to use with Ads or Free for Students and Teachers, \$5/month no ads or \$50/year no ads.






# **Unclaimed Property** -

If you have royalty interest, from time to time funds can show up in the State's unclaimed property. Could be as simple as a typo in the address where check was sent. This is good to check once or twice a year. Additionally, unknown respondents from a pooling order could have their funds end up in MOEA.

# Coalition of Oklahoma Surface and Mineral Owners - COSMO



OIPA Committed to promoting the interest and welfare of independent oil and gas operators, working interest owners, royalty owners and business that provide services to the energy industry in Oklahoma.

IPAA a national trade association representing independent oil and natural gas producers. An advocate for the industry and provides economic and statistical information about domestic exploration.

# APPS for phones/tablets Baker Hughes Rig Count

Easy to see where the activity/play are.

Click on a rig represented by a pin and receive additional well information.

# Schlumberger

An Oil & Gas Industry dictionary. Type in your criteria and the results are displayed.







# **PennEnergy**

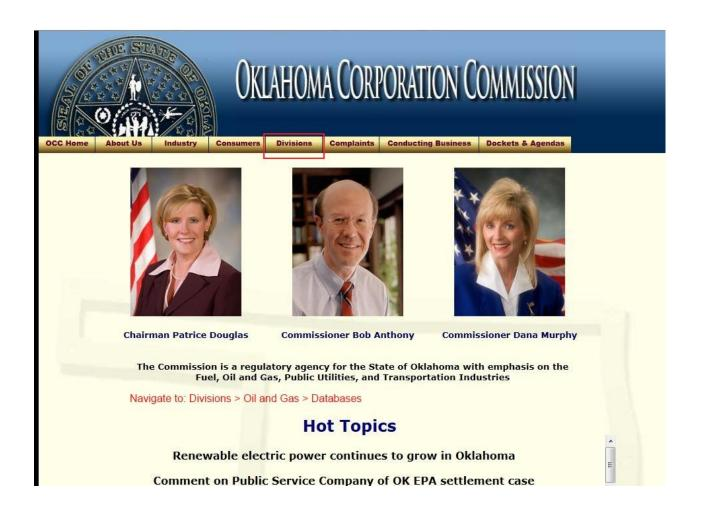
Oil and Gas Industry news articles both domestic and international.

## **Arrow**

An Oil and Gas price index. Also shows the Dow Jones and NASDAQ.







http://www.occeweb.com/index.html

From the home page navigate to Divisions > Oil and Gas > Databases

# **Web Application Information**



(PLEASE READ - Very Important) The following instructions do not apply to "New Well Browse".

- Follow these <u>special instructions</u> if your computer's operating system is XP, Vista or Windows 7. .
- DSL, Cable or other High Speed Internet connection highly recommended.
- recommended.
  32 bit Apple computers do not have to download or install the IInitiator or the windows fix. Just run it directly from Safari.
- Case Processing and the Oil and Gas Database do not run on Firefox 3.6. They will run on earlier versions.
- · Please set your display to 1024 x 768 for best results.
- Please set your browser to allow pop-ups for this site or hold down the CTRL key then click on the button.
- · You can link to scanned images after executing a search.
- If you have any questions, you may call our helpline at (405)521-3636 between the hours of 8:00 am to 4:30 pm Monday through Friday.
- You will be prompted to download JInitiator the first time you use our web applications. This is required to run the Case Processing and Oil and Gas Database. Left click the bar that appears and tell it to run the ActiveX control.
- Depending on your internet connection, this download will take from 3 to 45 minutes and 25 megabytes of hard disk space.

Oil & Gas Web Application Instructions and Help
County Code Table
Instruction Manual

## **Database Links**

### Case Processing Web Application

Research judicial and administrative case information.

#### Oil and Gas Data Mining

### New Well Browse Database

Search for old and new well information in the "New Well Browse Database".

New Well Browse Database Help

#### Soil Farming Database Web Application

Research Drilling Mud Soil Farming Locations

### Commingle Database

#### Archived Oil & Gas Database

Includes Well Browse Information before June 2, 2010
Requires installation of Jiniator to use this database. Please see link in instructions above.

Return to OCC Home Page Disclaimer

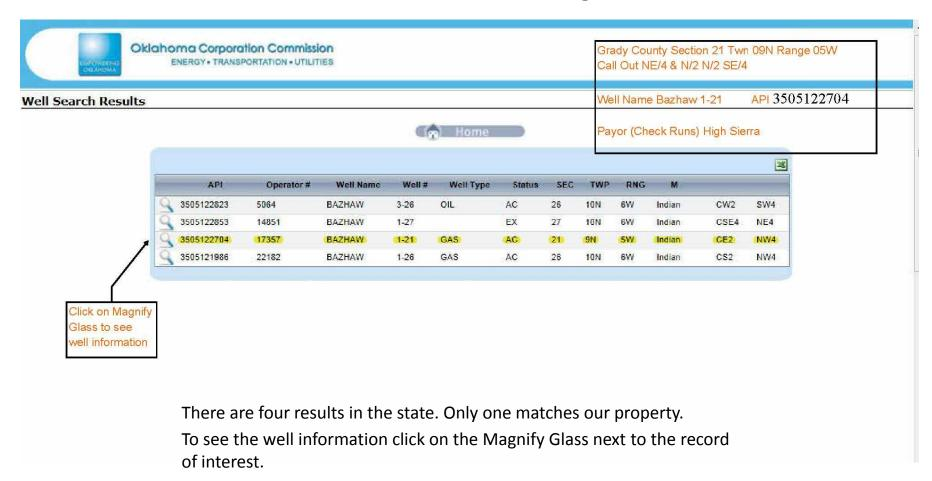
# **New Well Browse Database**

CHECONAL PRODUCTION OF THE PRO	clahoma Corporation Commission ENERGY • TRANSPORTATION • UTILITIES	Grady County Section 21 Twn 09N Range 05W Call Out NE/4 & N/2 N/2 SE/4
Welcome to the Okl	ahoma Corporation Commission's Well Data System.	Well Name Bazhaw 1-21 API 3505122704
	(n) Home	Payor (Check Runs) High Sierra
Surface or Bottom Hole Location?	API Number  API Number  Ex: 35003; 3500300001; 35003000010000  Location  County Section Township Range Meridian Quarters Select County  Ex: 29 Ex: 06S Ex: 13E Ex: IM  Surface Hole Bottom Hole  Operator Name/Number	This site requires to allow pop up windows. Make sure that if asked you always allow for this site to allow pop up windows.  Clear

Very friendly to open text searches. For example if you knew the well name started with Baz (Bazhaw). Just enter Baz. If your results are to great enter more known criteria to narrow your results.

Make sure that your Browser is set to ALLOW POP UPs ON THIS SITE.

# **Well Search Results Page**



# **Well Information - Basic**

	rporation Commission transportation • utilities					
Basic Well Information						
API Number Operator Name Well Name County OG Well Status Effective Date	3505122704  VEENKER RESOURCES INC  BAZHAW  GRADY  AC  Permits	Operator 17357 No. 1-21 Code 0 Class  Completions  Product	Legal 21 Location Quarters Surface 1320 Footages Latitude 35.243456 Dist. 0	9N 5W CE2 S 1980 Longitude -97.73467 Elevation 0	Indian NW4 W	

You can search Google Earth by Lat and Long

Here is the basic well information. API number will be important if you do not already have it.

Also you can search Google Earth by Latitude and Longitude to find the exactly location of the well.



example: 1/1/2001 or 1/1/2001 to 1/31/2001

example: 1/1/2001 or 1/1/2001 to 1/31/2001

There are many Form #s, you can review them here or on the All Images page..

Form 1000 contains information relating to Well Permits and Applications.

Form #	1000	Choose Form # from the drop down box
Legal Location		example: 0711N10E or 1201N24ECM
	Check to exclude	le ECM Legal Locations
API#	05122704	example: 00724967
Well Name		example: "Hudson 1-12" or "hudson"
Operator #		example: 01701-0 or 01701
District #		example: 1

Type in your search criteria then click the 'Search' button.

to

to



Effective/Approved

Date

Scan Date

OCC Imaging - OG Well Records

<u>ID</u>	<b>Form</b>	Legal Location	<u>API</u>	Well Name	Operator #	Eff/Test Date	<b>ScanDate</b>
861887	1000	2109N05W	05122704	BAZHAW #1		8/28/1997	7/29/1999
861889	1000	2109N05W	05122704	BAZHAW #1		8/28/1997	7/29/1999

Form 1000 Permit and Application for New Well.

## **Basic Well Information**

Number Operator Name Well Name County OG Well Status Effective Date	3505122704  VEENKER RESOURCES  BAZHAW  GRADY  AC	Well No. 1-21 Code 0 Class	Ouarters	9N 5W Ind CE2 N S 1980 W Longitude -97.73467 Elevation 0

Click on the Magnify glass for details.

There can be multiple completion dates, for example, if the well was recompleted in a new formation.

Clicking on completions, results in basic information about each completion for your well. In this example there is only one completion. Had there been a recompletion, for example going up hole and recompleting in a new formation, an additional completion record would be listed here.

Clicking the Magnify Glass, results for the completion are listed.

Any where you see the Microsoft Excel Icon, you can download that information to your computer in Excel format.

Notice at the bottom tabs for:

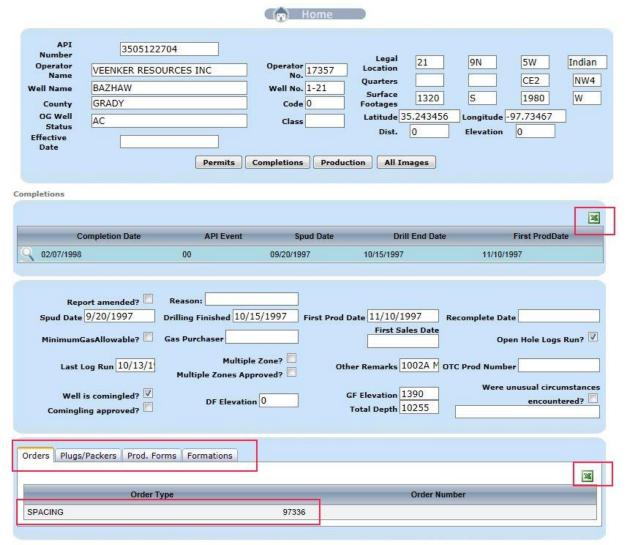
**Orders** 

Plug/Packers

Prod. Forms

**Formations** 

Here we will get the Spacing Order number to find the unit size later.

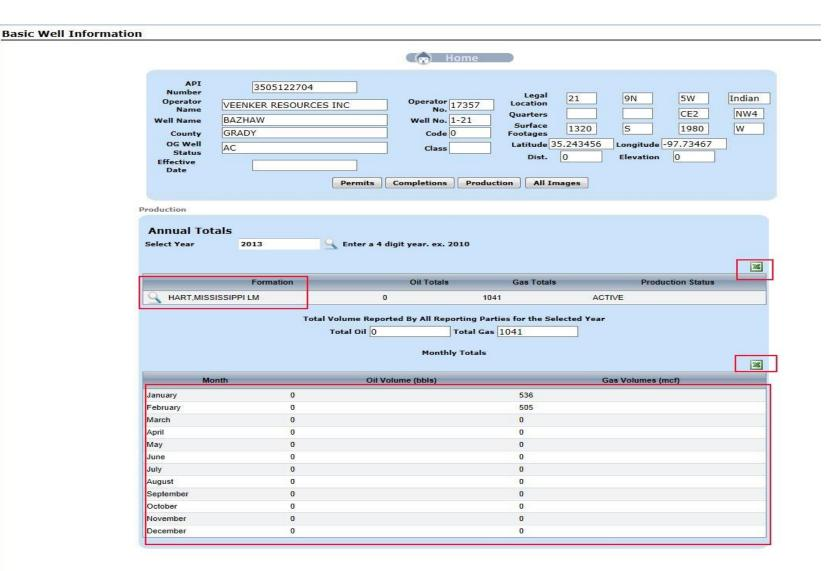




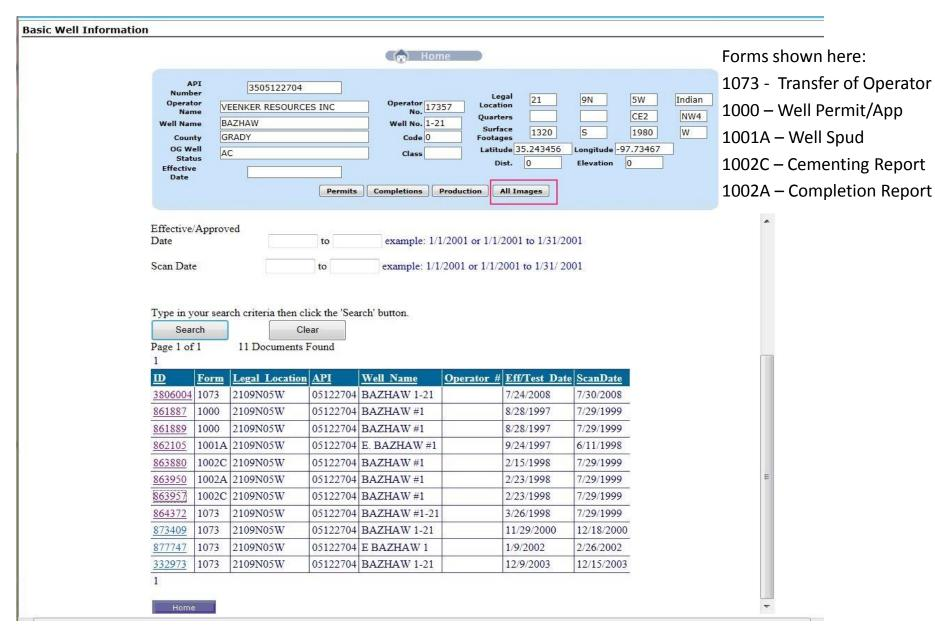
Enter the year and click on the magnify glass for results.

Clicking on the Production Button we see a place to enter a year and search for production.

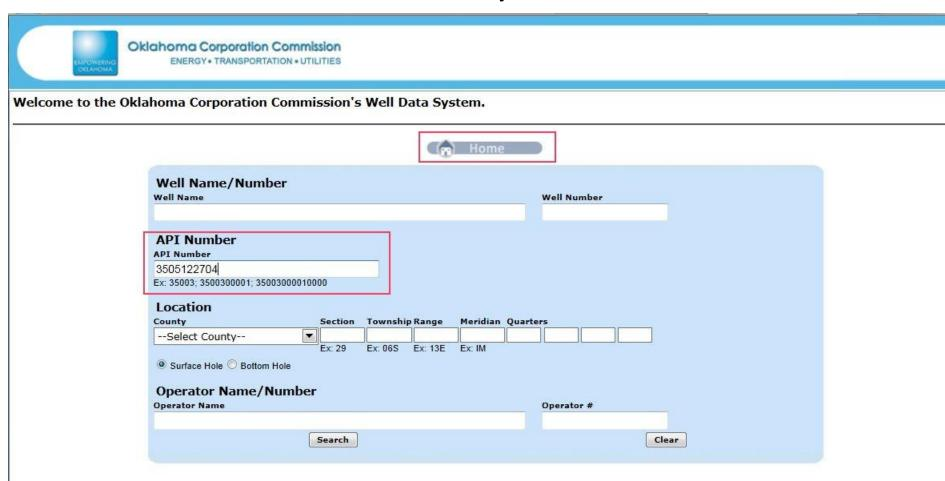
Production runs anywhere from 2-3 months or longer behind todays date. Similar to the Check runs you receive.



Searching on 2013 you can see the Producing Formation(s), Gas totals, Production Status and Volume reported by month for 2013.



# **New Well Browse by API number**

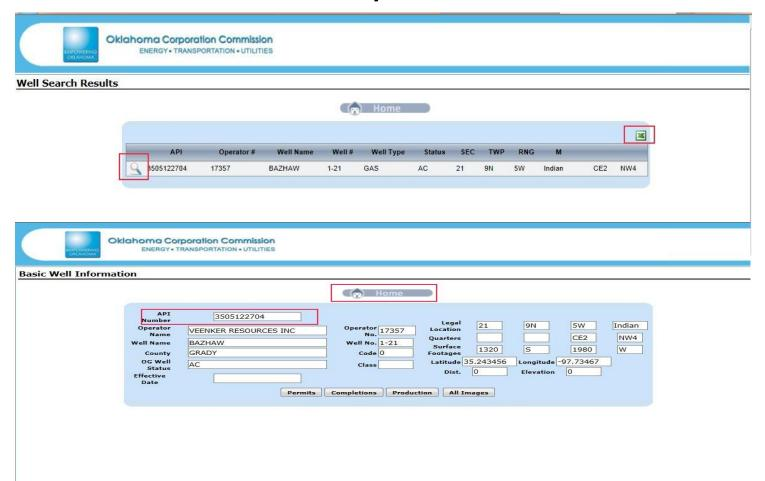


Make sure to not enter any dashes. Only the number:

For example:

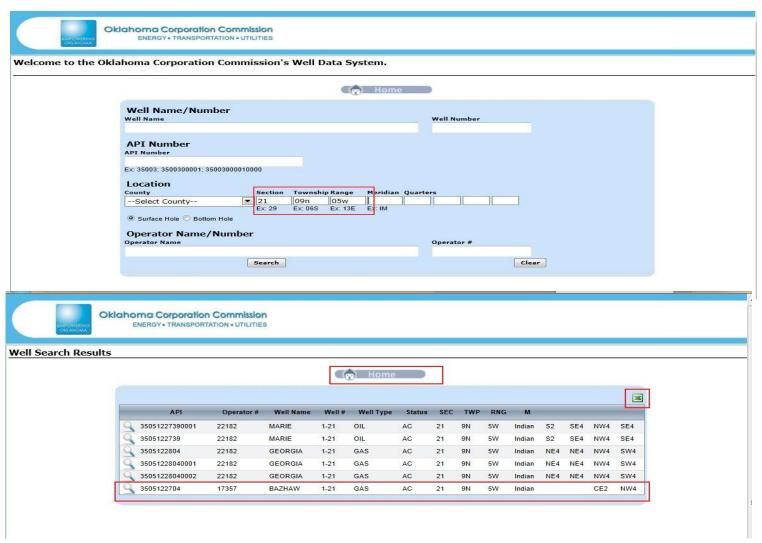
35-051-22704 should be enter as 3505122704

# **Well Search by API Results**



Entering the API, found on some check runs will take you directly to the well records for your well.

# Well Search by Section / Township / Range



You can search by a few or as many criteria. For example if you wanted to see all the well in this township just enter 09N and 05W. To narrow your results enter the Section and even enter a Quarter section.

# **Imaged Documents – Cases/Orders/Production Records**



http://www.occeweb.com/index.html

From the home page navigate to Divisions > Oil and Gas > Imaged Documents

# **Imaged Documents Home Page**

# **OCC Imaging Web Application**

Oil and Gas Production

Oil and Gas Well Records Forms

Oil and Gas Well Logs

Oil and Gas Unitization

Oil and Gas 1040 Forms

UIC 1012, 1072, and 1075 Forms

UIC 1014 Forms

OAP Orders and Case Files

Show an example of looking up Case Files

**PUD Tariffs** 

PUD Telecom Promotions

Transportation

If you have <u>trouble printing PDF images from your Web browser</u> this may help. If you do not already have it you will need the free <u>Adobe Acrobat Reader</u> to view the second <u>Help</u> page as well as the newer images.

Please note that these images are provided as is with no support provided at this time. If you would like to log a question please see the top of the <u>FAQ</u> page, which shows the number where you can log the question along with your email address and any other comments.

## NEW DEVELOPMENT:

#### 5/6/2009

All documents with the exception of well logs are now in Adobe PDF format.





All documents except Well Logs are in PDF file format. It is necessary to have a PDF Reader like Adobe Reader installed on your computer to see and print the files.

Start by looking as OAP Orders and Cases Files.

Oklahoma Corporation Commission main website

## **OAP Orders and Case Files**

OCC Ima	aging - OAP (	Orders and Case Files	This is a good place to locate all documents related to a Pooling and/or Spacing.							
Case #	201204517	example: 200400501	There are a number of documents that are not							
Docket Code		example: See here for full list of docket codes	mailed to respondents that may be of interest.							
Case Type		example: See here for full list of case types	Every wonder why a pooling hearing seems to							
Order#		example: 412345	take so long for the order to be issues?							
Date	to	example: 1/1/2001 or 1/1/2001 to 1/31/2001	One reason could be a Motion to Protest.							
Scan Date	to	example: 1/1/2001 or 1/1/2001 to 1/31/2001	One reason could be a Motion to Protest.							
Type in your se	earch criteria then click t	he "Search" button.	This Case# came from a property last year you car see that the first four digits are the year.							
Home		Cause assigned to a Spacing and/or Pooling and additional related documents.	Case # 201204517							

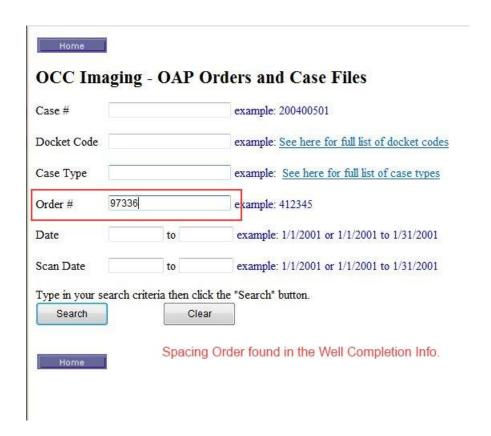


#### OCC Imaging - OAP Orders and Case Files

Case #	201204	1517	e	example: See here for full list of docket codes example: See here for full list of case types example: 412345									
Docket Co	de		e										
Case Type			e										
Order#			e										
Date		to		example: 1/1/2001 or 1/1/2001 to 1/31/2001									
Scan Date	8	to		example: 1	/1/2001 c	or 1/1/2001 to	1/31/2001						
Type in yo	ur search cr	iteria then cli	ck the 'S	Search' bu	tton.								
Search		Cle	ar										
Page 1 of	1 2	3 Documents	Found										
1													
<u>ID</u>	Case #	Docket Co	de Ca	se_Type	Order_	# Date	<b>ScanDate</b>						
4310731	201204517	AFFDAV	CD		0	7/27/2012	8/1/2012						
4315797	201204517	PUBLIC	CD		0	8/2/2012	8/22/2012						
4316215	201204517	PUBLIC	CD		0	8/2/2012	8/24/2012						
50552676	201204517	APPLIC	CD		0	7/23/2012	7/24/2012						
50557956	201204517	AFFDAV	CD		0	7/27/2012	8/2/2012						
50563624	201204517	PUBLIC	CD		0	8/2/2012	8/15/2012						
50563862	201204517	NOTICE	CD		0	7/23/2012	8/16/2012						
50566912	201204517	AFFDAV	CD		0	8/20/2012	8/22/2012						
50566916	201204517	AFFDAV	CD		0	8/20/2012	8/22/2012						
50577896	201204517	PREHRG	CD		0	9/7/2012	9/14/2012						
50581116	201204517	ORDER	CD		602253	9/20/2012	9/20/2012						
50595435	201204517	ORDER	CD		603189	10/16/2012	10/16/2012						
50606197	201204517	NOTICE	CD		0	10/26/2012	11/5/2012						
50610511	201204517	ORDER	CD		604137	11/14/2012	11/14/2012						
4317246	201204517	MOTION	CD		0	8/29/2012	8/29/2012						
4317361	201204517	NOTICE	CD		0	8/29/2012	8/30/2012						
4322854	201204517	EXIBIT	CD	0.	0	9/27/2012	9/27/2012						
4322855	201204517	EXIBIT	CD	(C	0	9/27/2012	9/27/2012						
4328390	201204517	ELECT	CD	re la	0	10/23/2012	10/25/2012						
4328497	201204517	AFFDAV	CD		0	10/22/2012	10/25/2012						
4329031	201204517	MOTION	CD		0	10/26/2012	10/29/2012						
4330097	201204517	ELECT	CD		0	10/29/2012	11/5/2012						

There are 23 documents related to the Pooling and Spacing of this property. The operator was Protested you can see by the Motion highlighted.

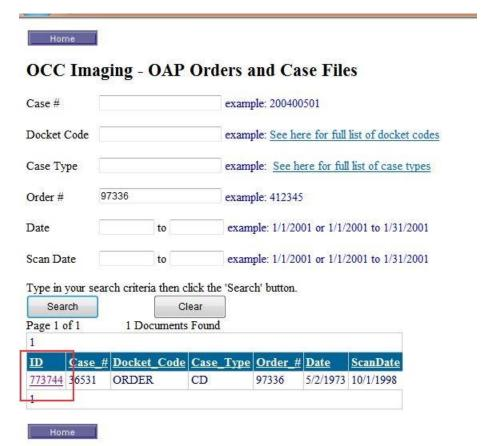
You can also see when the Affidavit of Mailing the Pooling Order was done. See Exhibits filed, such as the AFE (Approval for Expenditures) for the well.



Bazhaw
Spacing Order 97336
Grady County
S21 T9N R5W
NE/4 & N/2 N/2 SE/4
200 Gross Acres
17 Net Mineral Acres

Back to the OAP Order and Case Files webpage.

Looking up the spacing order for the Bazhaw well to find the size of the unit. Will show if our property is in the well and help us determine our unit and royalty interest.



Bazhaw
Spacing Order 97336
Grady County
S21 T9N R5W
NE/4 & N/2 N/2 SE/4
200 Gross Acres
17 Net Mineral Acres

Clicking on the ID number will bring up a PDF file of the Spacing Order. To get back to this page click on the back button on your Mouse or keyboard.

#### FINDINGS

1. That this is the Application of W. C. Payne for an Order establishing proper drilling and spacing units for the Toronto, Tonkawa, Missourian, Layton, Gibson, Osborne, Atoka, Hunton, Viola Lime, Bromide by amending Order No. 73246, as amended by Orders No. 82548, 90376 and 90672, to include Sections 16 thru 21 and Sections 28 thru 34, T9N-R5W and Sections 6 and 7, T8N-R5W and Section 36, T9N-R6W, and by vacating Order No. 75672, last Order No. being 94421, as to the Lower Pennsylvanian Sands under said lands, and establish 640-acre units for the Hart for the same lands, all in Grady County, Oklahoma; that the evidence shows that the Hart is the same common source of supply as that covered by Order No. 90365, which includes among other lands Sections 1 and 2, T8N-R6W, Grady County, Oklahoma.

**Unit Interest:** 

17nma/640acres

.026563 unit interest

**Decimal Interest:** 

.026563UI / 1/4 RI

.00664 dec. int.

2. That the Commission has jurisdiction over the subject matter herein; that notice has been given in all respects as required by law and by the rules of the Commission.

3. That the actual or prospective common sources of supply, named below, are expected to be encountered at the depths shown and same should be classified with drilling and spacing units and well locations established as follows:

Common Source of Supply	7	sification d Depth	Unit Size (acres)	Wel	l Location	
Toronto	Gas,	6800 ft.	640	100 mm 10	than 1320	feet
VAAR COR ARON WEEKS				to unit bo	undary	Bazhaw
Tonkawa	Gas,	6970 ft.		N.		Dazilaw
Missourian	Gas,	7200 ft.		II	11	Spacing Order 07226
Layton	Gas,	7900 ft.	11	311	H	Spacing Order 97336
Gibson		10,000 ft	<b>(II</b>	19	11	Grady County
Osborne		10,580 ft.		11	Ħ	Grady County
Atoka		10,950 ft	. "	11	n	S21 T9N R5W
Hunton		11,625 ft		H	11	
Viola Lime		12,275 ft		n		NE/4 & N/2 N/2 SE/4
Bromide	1 200 april 100	12,875 ft		11		200 Chass Vanes
Hart	200000 Farence of € 1000	10,100 ft.		n	)f	200 Gross Acres
	To get back to the sea	arch results CLIC	K you back button on your mo	use or keyboard.		17 Net Mineral Acres

#### **OCC Imaging Web Application**

Oil and Gas Production

Oil and Gas Well Records Forms

Oil and Gas Well Logs

Oil and Gas Unitization

Oil and Gas 1040 Forms

UIC 1012, 1072, and 1075 Forms

UIC 1014 Forms

OAP Orders and Case Files

PUD Tariffs

PUD Telecom Promotions

Transportation

If you have trouble printing PDF images from your Web browser this may help. If you do not already have it you will need the free <u>Adobe Acrobat Reader</u> to view the second Help page as well as the newer images.

Please note that these images are provided as is with no support provided at this time. If you would like to log a question please see the top of the FAQ page, which shows the number where you can log the question along with your email address and any other comments.

#### NEW DEVELOPMENT:

#### 5/6/2009

All documents with the exception of well logs are now in Adobe PDF format.





Back to the Imaging Documents web page.

Clicking on Oil and Gas Production will allow you to search Monthly Production Reports submitted by Payors and Operators to the OCC.

These files are very large and most contain large amounts of data.

But can be useful if you wanting to see neighboring wells that the operator may have in an area and how they are producing.

In this example we will search on High Sierra and look for wells in Pontotoc County.

Oklahoma Corporation Commission main website

## OIL PURCHASER REPORTING NUMBERS

BARR ENERGY, L.L.C.	21144
CHESAPEAKE ENERGY MKT, INC.	19229
COFFEYVILLE RES CRUDE TRANSP, L.L.C.	21532
CONOCO/PHILLIPS COMPANY	01701
CRUDE MARKETING & TRANS, INC.	17637
EASTEX CRUDE COMPANY	22464
GAVALON, L.L.C.	22764
HIGH SIERRA CRUDE OIL & MARKETING, L.L.C.	22092
MURPHY ENERGY CORP.	22136
INTERSTATE OPERATING, L.L.C.	16339
OKLAHOMA PETROLEUM ALLIES, L.L.C.	22773
PACER ENERGY MARKETING, L.L.C.	22400
PHILLIPS 66 COMPANY	22985
PLAINS MARKETING, L.P.	20580
SHELL TRADING	21226
SUNOCO PARTNERS MKT & TERMINAL	21108
TEPPCO CRUDE OIL, INC.	20556
VALERO MARKETING & SUPPLY CO.	21409
VITOL	22580

This list was provided by:

OCC – Consumer Services Division

If you are needing a Purchaser/Payor reporting number call them at: 405-521-2613



## OCC Imaging - Oil & Gas Production

Form #		Y	Select Form # from drop down box
Production Date			example: 01/2004
Purchaser#	22092		example: 01079-0 or 01079 or 1079
Allowable Year		_	example: 2004
Operator #			example: 01079-0 or 01079 or 1079
Effective Date	1/1/2010	to 04/15/201	3 example: 1/1/2001 or 1/1/2001 to 1/31/2001
Type in your sear	ch criteria th	en click the "	Search" button.
Search		Clear	
Home			

Leave the Form # blank.

Enter the Purchaser # and an effective date range, the date the report was filed with the OCC.

Click Search.

Note: These files are very large. The production reporting here are the monthly reports, addendums and corrections submitted to the OCC by Purchasers/Payors for wells in the state of Oklahoma.



### Oil & Cas Draduction

Form #			▼ Select Form	Select Form # from drop down box									
Production	Date		example: (	example: 01/2004 example: 01079-0 or 01079 or 1079									
Purchaser	# 220	092	example: (										
Allowable	Year		example:	example: 2004 example: 01079-0 or 01079 or 1079									
Operator #	£ [		example: (										
Effective I	Date 1/1	/2010 to 04/15	/2013 example:	1/1/2001 or 1	/1/2001 to 1/31/20	001							
Type in yo	ur search c	riteria then click t	he 'Search' butt	on.									
Sear	ch	Clear											
Page 1 of	1 32	2 Documents Fou	ınd										
1													
<u>ID</u>	Prod_Dat	e Purchaser_#	Allowable_Yr	Operator_#	Effective_Date	e Form							
50240238	01/2011	22092-0			2/25/2011	300R							
50473363	01/2012	22092-0			3/21/2012	300R							
50672051	01/2013	22092-0			4/1/2013	300R							
50279965	02/2011	22092-0			4/21/2011	300R							
50494618	02/2012	22092-0			4/18/2012	300R							
50287605	03/2011	22092-0			5/4/2011	300R							
50512605	03/2012	22092-0			5/16/2012	300R							
50301440	04/2011	22092-0			5/26/2011	300R							
50533145	04/2012	22092-0			6/21/2012	300R							
50324826	05/2011	22092-0			6/30/2011	300R							
50546979	05/2012	22092-0			7/16/2011	300R							
50340159	06/2011	22092-0			7/28/2011	300R							
50581233	06/2012	22092-0			9/20/2012	300R							
50160429		22092-0			9/28/2010	300R							
200013 011010	07/2011	22092-0			9/6/2011	300R							

High Sierra has 32 documents found in our date range.

The most recently filed Production is for the month of January 2013 and was filed on April 1st, 2013.

Clicking the ID will bring up the 300R submitted. This document is nearly 400 pages long and will load slowly.

Please take caution when printing, you may only want to print one page or a range of pages.

OTC 300-R-7-81	Co Reporting No. 22092	A	roducer	X 21	Purchaser	GR	OSS PRODUCTION OKLAHOMA TA Gross Produ	AX CO	MMISSION		T _	County	Name	Prod Code	S 2027077200	Page	286 of
	FEI or SS No. 03-0611248			(/Tracer No.		2501 Lincoln Boul Oklahoma City, Oklaho			levard	1		PONT	отос	1	01 13	Type of Report	of Report
1286 KIMBROUGH 1 2	Production Unit No	Prod/Purch 2238		iross Volume 0.00		Gross		T	BTU	NGPA	Gas Code	- 60	Tier Cat 1	Oil Clas	s Add Value	•	Tax Reimb
AND 3	123-039699	Exempt	Dec Equ			Ex Value		-	Net Volume	Net Volume		Net Value			IG P Tax Due		P E Tax Due
		Code	0.0	0000000	0	0.00		0.00	13078010-278-97-0	0.	00	0.0000000000000000000000000000000000000		0.00	EV201 - NESTING 0160015	0.00	0.0
1267 NEZ HISLE 1 AND	Production Unit No	Prod/Purch	8	oss Volume	0.00	Gross	Value 0.00	T	BTU	NGPA	Gas Code	Gravity	Tier Cat	Oil Clas	s Add Value		Tax Reimb
)	123-041308	Exempt	Dec Equ	uiv			Ex Value	_	Net Volume		_	Net Value		0.70	IG P Tax Due		P E Tax Due
		Code	100000000000000000000000000000000000000	0000000	Salta Monte Control Co.	0.00	C1507/100200/11/	0.00			00	(0)(7)(7)(7)		0.00		0.00	0.0
1284 KIMBROUGH A 1	Production Unit No	Prod/Purch		ross Volume Gross V		Value 0.00	Π	BTU	NGPA	Gas Code	Gravity	Tier Cat	Oil Clas	s Add Value		Tax Reimb	
AND 2	123-041309	Exempt	Dec Equ	tiv	Ex Volume	20	Ex Value	-	Net Volume	_	_	Net Value		_	IG P Tax Due		P E Tax Due
AND Z		Code	CHARLES CONTRACTOR	0000000	The state of the s	0.00	TT551(8785005 ())	0.00	THOU TO BUTTO	0.00		130340000000000000000000000000000000000		0.00	01 100 000	0.00	0.0
1279	Production Unit No	Prod/Purch	Gro	oss Volume		Gross	1000000		BTU	NGPA	Gas Code	Gravity	Tier Cat	Oil Clas	s Add Value	-	Tax Reimb
HISLE 123 AND	123-041310	Exempt		Equiv Ex Volume 0.000000000 0.00			Ex Value	Mark	Net Volume		0000	Net Value	15	1 68%	IG P Tax Due		P E Tax Due
4		Code	A			0.00		Net volume 0.00		net value		0.00	O F Tax Due	0.00	TOTAL PROPERTY OF THE PARTY OF		
903890	Production Unit No	Prod/Purch	Gro	oss Volume		Gross	Value	1.00	BTU	NGPA	Gas	Gravity	Tier Cat	Oil Clas	s Add Value	0.00	Tax Reimb
CARTER	123-064362	92068					0.00			Code	Code	The same	1	2			
		Exempt De Code	Dec Equ			Ex Value	10.00 (0.00		Net Volume 0.00		Net Value			G P Tax Due		P E Tax Due	
	0.1.6.11.711	D 100 1	2000	0000000		0.00		0.00	0711		-	To :	F 0.	0.00	1	0.00	0.0
905189 LINDLEY GILLUM	Production Unit No	20282		Gross Volume 0.00		Gross	Gross Value 0.00		BTU NGPA Gas Code		Gravity	Tier Cat	Oil Clas	s Add Value		Tax Reimb	
9 TR1	123-076447-0-	Exempt De Code	Dec Equ				Ex Value	A. B. S. S. S. S.	0.00		alay - wasan - mara 2020			G P Tax Due	5.000.00000	P E Tax Due	
				0000000	00000		(	0.00					0.00	x x x x x x x x x x x x x x x x x x x	0.00	0.0	
905854 HART #1	Production Unit No	Prod/Purch Gn 935233		Gross Volume 0.00		Gross	Gross Value 0.00		1553		Gas Code	Gravity	Tier Cat 1	Oil Clas	s Add Value		Tax Reimb
	123-079045-2-	Exempt [	Dec Equ	Dec Equiv Ex Volume 0.000000000			Ex Value 0.00		Net Volume 0.00		Net Value		1 harrier cur	G P Tax Due		P E Tax Due	
		Code	0.0			0.00							0.00		0.00	0.0	
905167 ROBERTSON-GIL	Production Unit No	Prod/Purch 2028	8	oss Volume	0.00	Gross	Value <b>0.00</b>		BTU	NGPA	Gas Code	Gravity	Tier Cat 1	Oil Clas	s Add Value		Tax Reimb
LUM 16-1	123-079945	Exempt Code	Dec Equ	uiv	Ex Volume		Ex Value		Net Volume 0.00		Net Value		0.00	G P Tax Due	0.00	P E Tax Due	
			0.0	0.00000000		0.00	(	0.00								0.0	
905168 ROBERTSON-GIL	Production Unit No	Prod/Purch 2028	S 11111	oss Volume	0.00	Gross	Value 0.00		BTU	NGPA	Gas Code	Gravity	Tier Cat 1	Oil Clas	s Add Value		Tax Reimb
LUM 17	123-079945-1-	Exempt	Dec Equ	Dec Equiv Ex Volume			Ex Value	_	Net Volume		Net Value	Net Value		G P Tax Due		P E Tax Due	
		Code				0.00	100 CONTRACTOR (1)		ACCOUNT OF THE PROPERTY OF THE		00	V 1000000000000000000000000000000000000		0.00		0.00	0.0
				Io V-I	100000	10	Second Makes		To						A 44 1/4-L		[7 0 1
	PAGE TOTALS		Gross Volume 0.00		S-0000	Gross Value								Add Value		Tax Reimb	
	PAGE TOT	ALS		E	Ex Volume	0.00	Ex Value		Net Volume 0.00			Net Value 0.00			G P Tax Due		PETax Due 0.00
					ross Value					-			Add Value		Tax Reimb		

₽ 4 286 / 393 **-** ↓ ∠

**COUNTY TOTALS** 

P E Tax Due

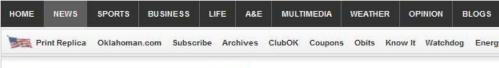
G P Tax Due

Net Value

#### TODAY'S WEATHER FORECAST

Thursday, April 18, 2013 H: 50° L: 37°, Partly cloudy







## More > Drilling Reports

#### Oklahoma oil and gas prices: April 18, 2013

April 18, 2013

OIL AND GAS PRICES Oklahoma crude oil prices as of 5 p.m. Wednesday: Oklahoma Sweet: Sunoco Inc. — \$83.25 Oklahoma Sour: Sunoco Inc. — \$71.25 Oklahoma oil and gas drilling activity posted Mar. 14: COMPLETION Ellis: Chesapeake Operating Inc.; Patricia Ann 7-18-24 No. 1H Well; SW1/4 SE1/4 SW1/4... Read More

#### Oklahoma oil and gas prices: April 17, 2013

April 17, 2013

OIL AND GAS PRICES Oklahoma crude oil prices as of 5 p.m. Tuesday: Oklahoma Sweet: Sunoco Inc. — \$85.25 Oklahoma Sour: Sunoco Inc. — \$73.25 Oklahoma oil and gas drilling activity posted Mar. 19: COMPLETION Alfalfa: Chaparral Energy LLC; Ruby No. 2H-36 Well; NE1/4 NE1/4 NW1/4 (NW) of... Read More

#### Oklahoma oil and gas prices: April 16, 2013

April 16, 2013

OIL AND GAS PRICES Oklahoma crude oil prices as of 5 p.m. Tuesday: Oklahoma Sweet: Sunoco Inc. — \$85.25 Oklahoma Sour: Sunoco Inc. — \$73.25 Oklahoma oil and gas drilling activity posted May 3: COMPLETION Caddo: Citation Oil & Gas Corp.; West Cement Unit No. 5-16 Well; SE1/4 NW1/4 NE1/4 SE1/4... Read More

Good page to bookmark and see where the activity is taking place.

#### Oklahoma oil and gas prices: April 17, 2013

Published: April 17, 2013 

O
Leave a comment







#### OIL AND GAS PRICES

Oklahoma crude oil prices as of 5 p.m. Tuesday:

#### Oklahoma Sweet:



Sunoco Inc. - \$85.25

#### Oklahoma Sour:

Sunoco Inc. - \$73.25

Oklahoma oil and gas drilling activity posted Mar. 19:

#### COMPLETION

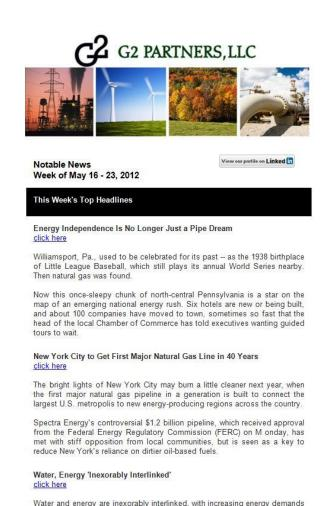
Alfalfa: Chaparral Energy LLC; Ruby No. 2H-36 Well; NE1/4 NE1/4 NW1/4 NW1/4 (SL) of 01-26N-12W; 426 barrels oil per day, 1,700,000 cu-ft gas per day; TD 10,720.

Beckham: Forest Oil Corp.; Edwards No.

01-22H Well; W1/2 SW1/4 SE1/4 SW1/4 (SL) of 22-11N-25W; 1,352,000 cu-ft gas per day, 38 barrels oil per day; TD 17,325.

Canadian: Cimarex Energy Co.; Anderson No. 3-29H Well; NW1/4 NW1/4 NW1/4 NW1/4 NW1/4 NW1/4 (SL) of 29-14N-10W; 1,925,000 cu-ft gas per day, 27 barrels oil per day; TD 17,431.





Notable News is a weekly publication from G2 Partners, LLC focused on showcasing the most important headlines in the Energy Industry.

## Internet Resources for Royalty Owners

Oklahoma NARO Convention May 8<sup>th</sup>, 2013

# Thank you www.FleetEnergyCo.com/NARO



By: Jack Fleet, CMM

jack@fleetco.com

214-354-5224

Fleet Energy Company, LLC

Fleet Family Mineral Properties, Inc.

Fleet Dickey Mineral Properties, LLC

